
LARGO-LOTTSFORD


APPROVED MASTER PLAN AMENDMENT & ADOPTED SECTIONAL MAP AMENDMENT



JULY 1990

PLANNING AREA 73

THE MARYLAND-NATIONAL CAPITAL PARK AND PLANNING COMMISSION



ABSTRACT

TITLE:

Approved Master Plan Amendment and Adopted Sectional Map

Amendment for Largo-Lottsford, Planning Area 73

AUTHOR:

The Maryland-National Capital Park and Planning Commission

SUBJECT:

Approved Master Plan Amendment and Adopted Sectional Map Amendment for Planning Area 73 of Prince George's County.

Maryland

DATE:

July 1990

SOURCE OF COPIES: The Maryland-National Capital Park

and Planning Commission

14741 Governor Oden Bowie Drive Upper Marlboro, Maryland 20772


SFRIFS NUMBER: 30590152306

NUMBER OF PAGES: 220

ABSTRACT: This document contains maps and supporting text of the Approved Largo-Lottsford Master Plan Amendment as well as a description of the Adopted Sectional Map Amendment. The Plan supersedes the 1977 Largo-Lottsford Master Plan. The Plan is also an amendment to the General Plan for the Maryland-Washington Regional District within Prince George's County, Maryland approved by the County Council in 1982. Developed by the Commission with the assistance of the Largo-Lottsford Citizens' Advisory Committee, this Plan discusses the history and existing plans of the area, and analyzes population, employment, land use and zoning characteristics. The Plan sets forth goals, objectives, concepts, recommendations and guidelines for each of the eight major elements: Circulation and Transportation; Environmental Envelope: Living Areas: Commercial Areas and Activity Centers: Employment Areas; Public Facilities; Parks, Recreation and Trails; and Historic Preservation. The planning process concentrated on a number of specific issues. Of major concern were (1) the future of undeveloped land along the east side of MD 202, (2) the balance between land use and transportation, and (3) the number and size of retail commercial areas within the Planning Area. This document also makes recommendations to implement the Master Plan during the ongoing planning and regulatory process. The Sectional Map Amendment section describes zoning changes which are designed to implement the Plan's land use recommendations.

LARGO-LOTTSFORD

APPROVED MASTER PLAN AMENDMENT & ADOPTED SECTIONAL MAP AMENDMENT



JULY 1990

PLANNING AREA 73

THE MARYLAND-NATIONAL CAPITAL PARK AND PLANNING COMMISSION

PRINCE GEORGE'S COUNTY PLANNING DEPARTMENT AREA PLANNING DIVISION (E/S) 14741 Governor Oden Bowie Drive Upper Mariboro, Maryland 20772

THE MARYLAND-NATIONAL CAPITAL DARK AND DLANNING COMMISSION

The Maryland-National Capital Park and Planning Commission is a bi-county agency, created by the General Assembly of Maryland in 1927. The Commission's geographic authority extends to the great majority of Montgomery and Prince George's Counties: the Maryland-Washington Regional District (M-NCPPC planning jurisdiction) comprises 1,001 square miles, while the Metropolitan District (parks) comprises 919 square miles, in the two counties.

The Commission has three major functions:

- the preparation, adoption, and from time to time amendment or extension of the General Plan for the physical development of the Maryland-Washington Regional District;
- the acquisition, development, operation, and maintenance of a public park system;
 and
- in Prince George's County only, the operation of the entire County public recreation program.

The Commission operates in each county through a Planning Board, appointed by and responsible to the county government. All local plans, recommendations on zoning amendments, administration of subdivision regulations, and general administration of parks are responsibilities of the Planning Boards.

DEPARTMENT OF PLANNING PRINCE GEORGE'S COUNTY

The Prince George's County Department of Planning (M-NCPPC):

- Performs technical analyses and offers advice and recommendations regarding most matters related to existing and future...
 - ...use of land including the enhancement of the physical environment, and ...provision of public facilities and services.
- Works on a set of specific projects and tasks annually set forth in a work program and budget adopted by the Prince George's County Council and performs such other tasks in response to emerging issues as resources permit.
- · Works under the direction of the Prince George's County Planning Board.
- Is an organization of people that is here to serve people....our elected and appointed
 officials, our fellow public staffs, and our citizens....individually and/or collectively. The staff will maintain a partnership with people. It will assist and advise
 you, and will expect your assistance and advice.
- Maintains competent and professionally able staff to perform our duties and responsibilities.

PRINCE GEORGE'S COUNTY COUNCIL

The County Council has three main responsibilities in the planning process: 1) setting policy, 2) plan approval, and 3) plan implementation. Applicable policies are incorporated into area plans, functional plans, and the general plan. The Council, after holding a hearing on the plan adopted by the Planning Board, may approve the plan as adopted, approve the plan with amendments based on the public record, or disapprove the plan and return it to the Planning Board for revision. Implementation is primarily through adoption of the annual Capital Improvement Program, the annual Budget, the Ten-Year Water and Sewerage Plan, and adoption of zoning map amendments.

THE MARYLAND-NATIONAL CAPITAL DARK AND PLANNING COMMISSION

John W. Rhoads, Chairman Gus Bauman, Vice Chairman

Prince George's County
Planning Board

John W. Rhoads, Chairman Roy I. Dabney, Jr. Samuel Y. Botts Morgan Wootten Margaret Smith Yewell Montgomery County Planning Board

Gus Bauman, Chairman Richmond M. Keeney Nancy Floreen Carol G. Henry John P. Hewitt

LARGO-LOTTSFORD CITIZENS' ADVISORY COMMITTEE

ROBERT C. HARDWICK, CHAIRMAN

WILLIAM R. BANWARTH MARGARET ANN BOLES WILLIAM BOSTON JOYCE S. CICALA ROBERT L. EDWARDS RON EDWARDS NORA GIORDANO LOIS A. HALL

ELIZABETH POWELL HARRY R. SMITH, JR. THOMAS H. WELSH

Special thanks to William Dean Frazier and Rod Bourne for their participation with the CAC during the plan-making process.

Prince Gootgrus County Planning Board

Monighted, County Herning Goseff

> Peter W. Hindads Chaussa Poy t. Dobney, Jo. Samuel V. Botts Morgan Wholeen Marcaret Scan Heret

Sub-Gelenan, Chab sen Authmond M. Keeney Maney Fill sen Carof fu Planry John P. Newst

THE REPORT OF THE PROPERTY OF

SAFER CONTRACTOR OF THE CO.

MITTALET RAMESTER MARKERET RAM ESTER WILLIAM VOLTOR

ROBERG LEGARNED POR ESCAPEE MORA GEORDARE FOIL A HALL

Politicalis Parios AAEST 2. Villa 1.OPACH. 26.59

grandia de la compansión La compansión de la compa

COUNTY COUNCIL OF PRINCE GEORGE'S COUNTY, MARYLAND SITTING AS THE DISTRICT COUNCIL

Legislative Ses	199.0						
Resolution No.		CR-70-1	1990				
Proposed by	The	Distric	t Co	uncil	,		
Introduced by _	Council	Members B	Bell,	Wilson,	Pemberton	and	Casula
Co-Sponsors					and the section		
Date of Introduction		Jul	Ly 24	, 1990			-
		RESOLU	ITION				

A RESOLUTION concerning the

Master Plan Amendment for Largo-Lottsford
(Planning Area 73)

FOR the purpose of approving the Master Plan Amendment for Largo-Lottsford, thereby defining long-range land use and development policies for the area generally bounded by the Capital Beltway on the west, U.S. Route 50 on the north, Enterprise Road and Watkins Park Road on the east, and MD 202 and White House Road on the south.

WHEREAS, the District Council and the Prince George's County
Planning Board of the Maryland-National Capital Park and Planning
Commission held a duly advertised joint public hearing on a

Preliminary Master Plan Amendment for Largo-Lottsford on January 23,
1990, said hearing held in conjunction with the Planning Board's
hearing on the proposed Sectional Map Amendment for Planning Area
73; and

WHEREAS, the Prince George's County Planning Board adopted the plan on March 29, 1990; and

WHEREAS, the District Council and the Planning Board held a

duly advertised joint public hearing on the Adopted Master Plan Amendment for Largo-Lottsford on June 11, 1990, said hearing held in conjunction with the District Council's hearings on the transmitted Sectional Map Amendment and proposed amendments to the Sectional Map Amendment as described in CR-40-1990, also held on June 11, 1990; and

WHEREAS, the District Council held a worksession on July 3, 1990, to consider the hearing testimony and the recommendations of the Planning Board and staff; and

WHEREAS, upon approval by the District Council, the Plan will define long-range land use policies and serve as a guide for future development of the area; and

WHEREAS, it is the intention of the District Council that a comprehensive review of the zoning within Planning Area 73 occur concurrently with the Master Plan Amendment so as to assure that the zoning is consistent with the land use recommendations of the Plan; and

WHEREAS, the adopted Master Plan Amendment contains a comprehensive rezoning proposal, i.e., Sectional Map Amendment, including appropriate maps, a list of proposed changes, and supporting details, as provided in Section 27-225 of the Zoning Ordinance.

NOW, THEREFORE, BE IT RESOLVED by the Prince George's County Council, sitting as the District Council for that portion of the Maryland-Washington Regional District within Prince George's County, Maryland, that the Master Plan Amendment for Largo-Lottsford, as adopted by the Maryland-National Capital Park and Planning

24

25

26

27

Commission on March 29, 1990, is hereby approved with the following amendments:

1. Revise the Plan Map so that the transit alignment between the Capital Beltway and MD Route 202 is shown on the northwest side of Lottsford Road. The following sentence should be added to the Plan text (under "Metrorail Proposal"):

"A building restriction line of 25 feet on both sides of the transit center line should be placed along the Metro alignment between the Beltway and MD 202."

- 2. Show the access road to the Collington Life Care Community as a collector road from Lottsford Road to a point 250 feet north where two subdivision streets and the driveway to Collington will meet. Revise Table 7, "Proposed Highway Network," accordingly.
- 3. Add, to the description of Employment Area 3, the following paragraph:

"The Sectional Map Amendment should recognize the existing employment zoning for most of the properties within the Employment Area. However, the 49.1+ acre property at the southern end should remain in the R-R Zone. Comprehensive design zoning (E-I-A) could be considered for this property if it can be demonstrated that transportation facilities will be adequate to accommodate an expanded employment area."

4. Add to the Plan text the following paragraph describing the 11.3+ acre property in the northeast quadrant of Harry

1

2

3

4

5

6

S Truman Drive and Mt. Lubentia Way, known as Hampton Crossroads:

"Because of its proximity to two townhouse developments and the Mt. Lubentia Convenience Center, the property on the east side of Harry S Truman Drive at the southern end of Neighborhood A should receive special design consideration. Development should provide for sufficient separation between the units constructed on the property and the adjacent This is particularly important if the townhouses. units are greater than two stories high. attention should also be given to buffering the units from the adjacent convenience center. Although the Plan map shows the property as Low Urban density residential, a limited density increase (above the Low Urban density range) could be granted via a Comprehensive Design Zone in order to encourage extra amenities that would create a high quality living environment. Furthermore, minimizing building envelopes through innovative design and mid-rise construction is encouraged."

- 5. Show the Scruggs property in the northwest quadrant of the intersection of Martin Luther King, Jr. Highway and Whitfield Chapel Road as Suburban density residential.

 Delete the two sentences describing this property under "Other Employment Areas" in the Employment Areas Chapter.
- 6. Show a proposed fire station in the vicinity of the

25

26

27

21

22

2324

2526

27

Ritchie-Marlboro Road and White House Road intersection at Ritchie Road on the Plan map. Add the following paragraph to the Fire and Rescue Facilities recommendations in the Plan text:

"Construct a new fire station in the vicinity of the Ritchie-Marlboro Road and White House Road intersection at Ritchie Road. This station will replace the existing Station #37 (Ritchie), whose accessibility will be reduced after realignment of Walker Mill Road east of Ritchie Road as recommended in the Suitland-District Heights Master Plan. Construction of the new station (and closing of the existing station) should coincide with construction of the programmed Interstate 95 interchange with Ritchie-Marlboro Road. This full service station will satisfy existing response time gaps in Planning Area 78, as well as provide service to Planning Area The preferred location of the station is within 73. Employment Area 4."

7. Revise and expand the Illustrative Sketch to illustrate area and property specific policies and proposals.

BE IT FURTHER RESOLVED that the staff is authorized to make appropriate text and map revisions to correct identified errors, reflect updated information, and incorporate the use/density/intensity changes resulting from Council actions as specifically described in this resolution.

Adopted this 24th day of July , 1990.

COUNTY COUNCIL OF PRINCE GEORGE'S COUNTY, MARYLAND, SITTING AS THE DISTRICT COUNCIL FOR THAT PART OF THE MARYLAND-WASHINGTON REGIONAL DISTRICT IN PRINCE GEORGE'S COUNTY, MARYLAND

BY:

CMC

Cark of the Council

Jo Ann T. Bell

Chairman

ATTEST:

TABLE OF CONTENTS

	Dago	
	Page	
INTRODUCTION	1	
Foreword Plan Highlights About This Plan Amendment Amendments to Existing Plans	3 5 7 13	
PLANNING BACKGROUND	17	
Chronology of Change and Historic Planning Perspective Existing Situation: Land Use, Zoning, Population,	19	
Dwelling Units and Employment	23	
THE PLAN	31	
Circulation and Transportation	33 49 57 73	
Employment Areas	83 93 105 113	
ONGOING PLANNING PROCESS	119	
COMPREHENSIVE REZONING: ADOPTED SECTIONAL MAP AMENDMENT	123	
APPENDICES	183	. (16)
A. Guide to Zoning Categories	185	
B. Assessment of Environmental Features	199	

LIST OF TABLES

		3	Page	
Table	1:	Existing Land Use	23	
Table	2:	Residential Land Development Activity Since 1985	24	
Table	3:	Approved Zoning Changes Since Adoption of the 1978 Sectional Map Amendment	24	
Table	4:	Inventory of Zoning Including Changes Since SMA Adoption		
Table	5:	Pending Zoning Applications	27	
Table	6:	Population, Dwelling Units and Employment		
Table	7:	Proposed Highway Network		
Table	8:	Residential Implementation Zones	59	
Table	9:	Existing and Proposed Dwelling Units by Community	62	
Table	10:	Projected Public School Enrollment and Capacity, 1988 and Build-Out	97	
Table	11:	Projected Public School Enrollment at Build-Out, by Community	97	
Table	12:	Inventory of Existing Schools and Unimproved Sites Serving the Largo-Lottsford Planning Area		
Table	13:	Fire Response Time Standards and Maximum Distance Criteria	100	
Table	14:	Existing and Proposed Zoning Inventory	128	
Table	15:	Aggregate Inventory of Proposed Zoning Changes	129	
Table	16:	Summary of Proposed Zoning Changes by Major Policy Area	129	
Table	17:	Proposed Zoning Changes, Enterprise Community	133	
Table	18:	Proposed Zoning Changes, Northampton Community	138	
Table	19:	Proposed Zoning Changes, Largo Community	142	
Table	20:	Comprehensive Rezoning, Log of Pending Zoning Applications	146	
Table	21:	Land Use/Zoning Comments and Requests	148	
Table	22:	Requests for Rezoning	152	

LIST OF MADS

			Page
Мар	1:	Approved Zoning Changes Since Adoption	26
Мар	2:	Pending Zoning Applications	28
Мар	3:	Proposed Highway Network	39
Мар	4:	Community Structure	61
Мар	5:	Proposed Commercial Areas and Activity Centers	77
Мар	6:	Major Employment Areas	85
Мар	7:	Existing and Proposed Public Facilities	94
Мар	8:	Fire Response Level of Service	101
Мар	9:	Proposed Trail System	111
Мар	10:	Historic Properties	114
Мар	11:	Largo-Lottsford Communities	131
Мар	12:	Proposed Zoning Changes, Enterprise Community	132
Мар	13:	Proposed Zoning Changes, Northampton Community	137
Мар	14:	Proposed Zoning Changes, Largo Community	141
Мар	15:	Land Use/Zoning Comments and Requests	147

LIST OF FIGURES

		Page
Figure 1:	Largo-Lottsford Plan Amendment and SMA Procedures	9
Figure 2:	Physiographic Analysis	51
Figure 3:	Perceptual Analysis	52
Figure 4:	Employment Area Site Planning for Transportation	89
Figure 5:	Public Facilities Planning and Implementation	95
Figure 6:	Park Classification System	106
Figure 7:	Trail Classifications	107
Figure 8:	Trail Classification System	108
Figure 9:	Bikeway Classification System	109
Figure 10:	Historic Sites in the Largo-Lottsford Planning Area	115